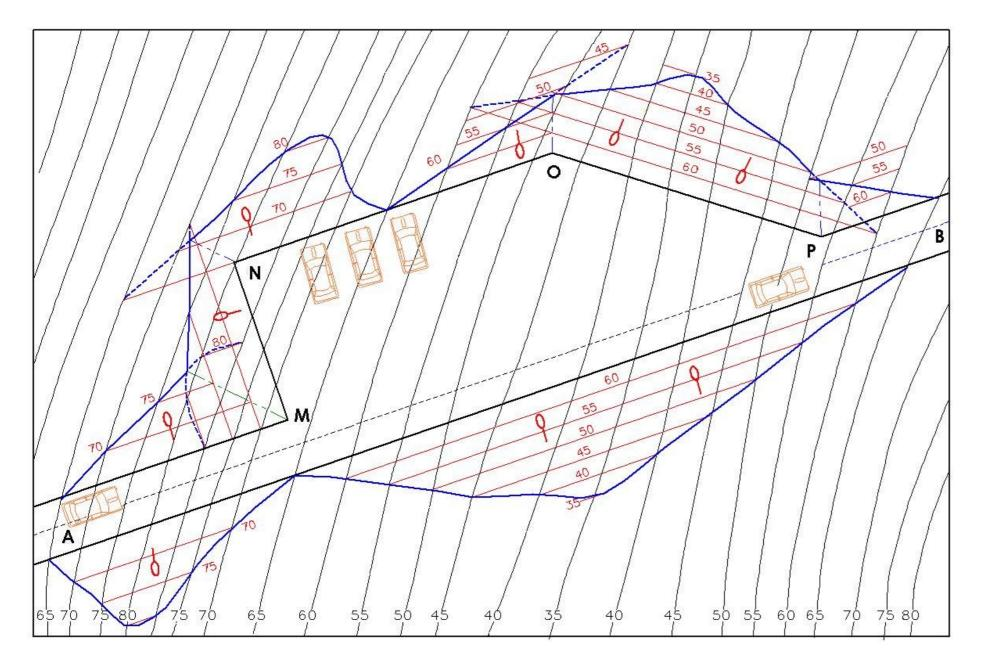
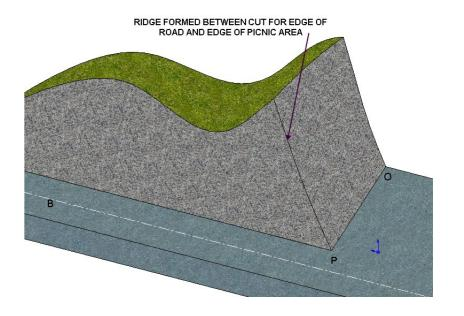
## **EARTHWORKS 3**

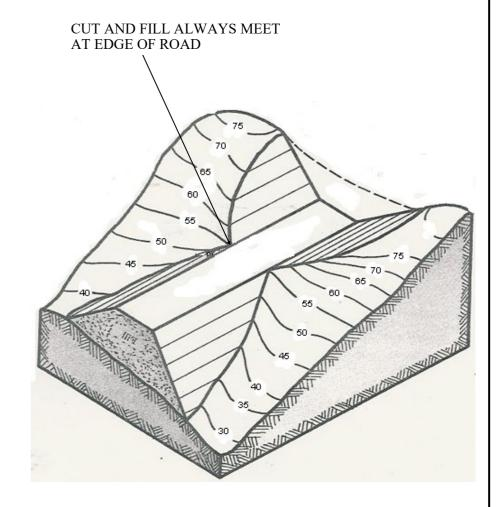
The accompanying drawing shows ground contours at five-metre intervals. AB is the centreline of a proposed level roadway. MNOP is the outline for a proposed level parking area. The roadway and picnic area have the following specifications:

- (i) width of the roadway is as shown.
- (ii) formation level is 65m
- (iii) side slope for cuttings 1:1.5
- (iv) side slopes for embankments 1:1

On the drawing show the outline of the earthworks necessary to accommodate the roadway and parking area.







<b>(t</b> <sup>4</sup> )	TECHNOLOGY SUBJECTS SUPPORT
	SERVICE

DESIGN & COMMUNICATION GRAPHICS
GEOLOGIC GEOMETRY 6

NAME:		<b>DATE:</b>	
	· · · · · · · · · · · · · · · · · · ·		·